APPENDIX B On-Line Survey and Results

THIS PAGE LEFT INTENTIONALLY BLANK

Fall City Park District - Recreational activities survey

Exit this survey

1. Default Section

In 2008 the citizens of Fall City approved an initiative to form the Fall City Metropolitan Park District. The ballot initiative passed by 58% in the February of 2009 elections.

The newly formed Commission is now uniquely positioned to partner with King County to manage, improve and potentially expand park amenities at Fall City park and possibly other public park locations.

In an effort to guide the direction and goals of the Fall City Park District we invite you to participate in a brief survey to provide feedback on your current use and preferences for future use of Fall City Park as well as new park and trail possibilities.

We appreciate your time in submitting this survey and your continued support of Fall City Parks!

1. Do you currently live in the boundaries of the Fall City Park District (also the boundary

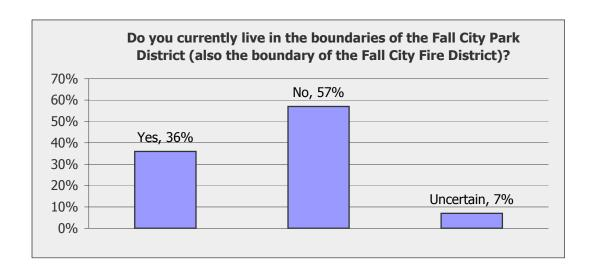
of the Fall City Fir	e District?				
☐ Yes					
No				erakan alah 1-12 Pransi berasan bindanggan serencepangan serak salah salah sebagai dan sebagai sebarah	amenta munto - Alegá es-esperante entre presente perese el frese letre
Uncertain	ener variatisch is siese erweise variantersche verde in de derweise zu abstante verwa-	in New York (New York (New York (New York)) (New York) (New York) (New York) (New York) (New York) (New York)	uch fed 1990er Arcill (1995 collect) (A. e. e. e. construées e écs écs e en entre collecté (1905) e éta e e	k-kantarahka katili. Masaatini meskea hikistibesh itre-ett etersasiri ka-ci asakat siskaratar	en levikh de em temberek behallete ett selver ett en
2. Do you currentl	y use Fall Cit	y Park and if so	how often?		
☐ Never use/visit	the Park				
☐ 1 to 6 times pe	r Year			el de la la sació de el comenza de la decentra de la la la comenza de la la la comenza de la la la comenza de La comenza de la la comenza de la comenz	
7 to 12 times p	er year	an arangan at dan bara mang tersebandi an arang ang ar melangkapitah unanggan sang unanggi			
☐ More than 2 tin	nes per month	e mendre et en enement en stande de mentition en stand bedreg ist et sociale en en en en et para ex e	usk ong forecony i mi vegitay dimi maguafaudig popularing mangsangkin ong men	maj Stavova provincija, ki miestri i miestrini kaj ki kiestrija sinjerije in je in vienije nej velmija krijenja	and the growing of the depth of the control of the
3. Of the activities	already offe	red at Fall City F	Park which do	you use most fr	equently?
	Use often	Use occassionally	Use rarely	Never use	N/A
Baseball field	\bigcirc	0	0	0	0
Horse arena	\bigcirc	\bigcirc	\circ		\circ
Parking trailhead for Snoqualmie Valley Trail use	0	0	0	0	0
River access (walks or boats)	0	0	0	0	0
Soccer fields	\circ	0	\bigcirc	\bigcirc	0
Visit hopps shed	\bigcirc	\bigcirc	\bigcirc	\bigcirc	\bigcirc

4. What existing recreational opportunities would you like to see improved and/or expanded at Fall City Park?

	High priority	Medium priority	Low priority	No interest
Baseball field	0	\bigcirc	\bigcirc	0
Soccer field	0	\circ	\bigcirc	
Horse arena	0	0	0	\bigcirc
Parking for Snoqualmie Valley Trail	0	0	0	0
Access to the river	0	\circ	\circ	\circ
Access to the hopps shed	0	0	0	0
General hiking, walking or play	\circ	\circ	\circ	\circ
5. What recreation		ld you like to see ac	dded to or expand	led to potential
park sites in the Pa	High priority	Medium priority	Low priority	No interest
Baseball field)	()		
Soccer field	\circ	0	0	0
Horse arena	\circ	\circ	0	0
River access	0	0	0	0
Skateboard	\circ	0	0	0
Tennis	0	0	0	\circ
Bicycle trails	0	0	0	0
Walking trails	0	0	\circ	0
Open use play fields	0	0		\bigcirc
Children's play ground	0	\circ	0	0
5. What recreationa	I opportunity we	ould you like to see n questions 4 or 5 a	established at Fa	II City Park or
- Potential loca	tion not listed if		bove.	
		and submit this surve		
priorities of the Fall Ci	ty Metropolitan Pa	ark District for the con	ning planning cycle.	
Best Regards,				
Fall City Metropolitan i http://fallcityparks.org				
,,	_	Done		

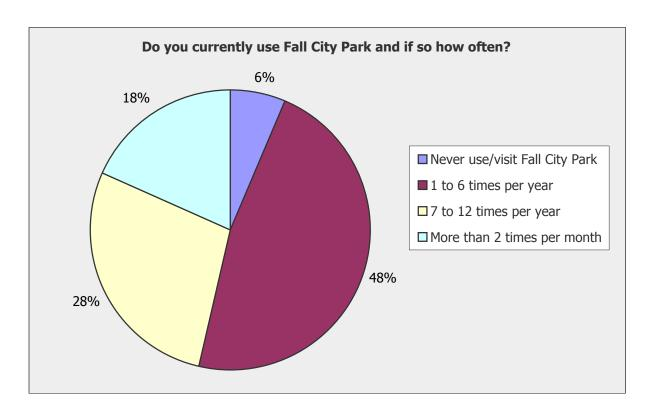
Fall City Park District - Recreational activities survey

Do you currently live in the boundaries of the Fall City Park District (also the boundary of the Fall City Fire District)?					
Answer Options	Response Percent	Response Count			
Yes	36%	256			
No	57%	404			
Uncertain	7%	48			
ans	wered question	708			
sk	ripped question	1			
	total	709			



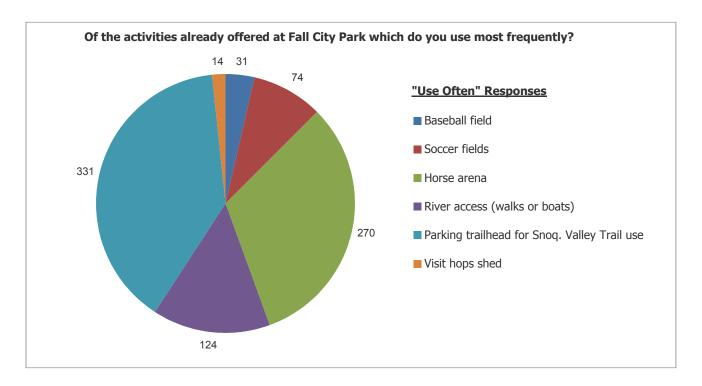
Question 2Fall City Park District - Recreational activities survey

Do you currently use Fall City Park and if so how often?					
Answer Options	Response Percent	Response Count			
Never use/visit Fall City Park	6%	46			
1 to 6 times per year	47%	333			
7 to 12 times per year	28%	198			
More than 2 times per month	18%	129			
ansv	vered question	706			
sk	ipped question	3			
	total	709			



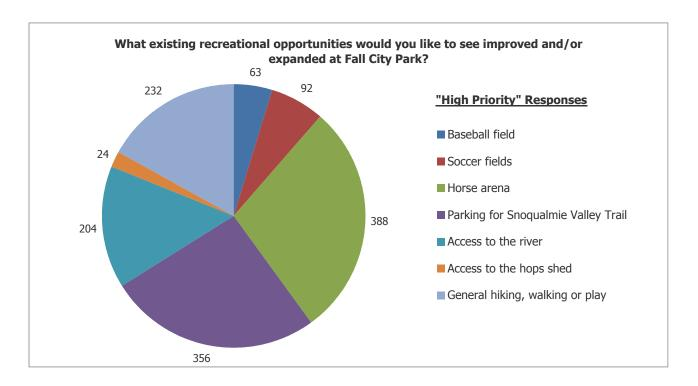
Question 3Fall City Park District - Recreational activities survey

Of the activities already offered at Fall City Park which do you use most frequently?								
Answer Options		Use often	Use occassionally	Use rarely	Never use	N/A	Rating Average	Response Count
Baseball field	4%	31	43	42	214	31	3.33	361
Soccer fields	9%	74	61	30	196	30	2.96	391
Horse arena	32%	270	139	36	103	14	1.95	562
River access (walks or boats)	15%	124	147	82	72	15	2.24	440
Parking trailhead for Snoq. Valley Trail use	39%	331	167	53	30	10	1.62	591
Visit hops shed	2%	14	31	77	208	33	3.45	363
			•			answered	d question	705
						skipped	d question	4
							total	709



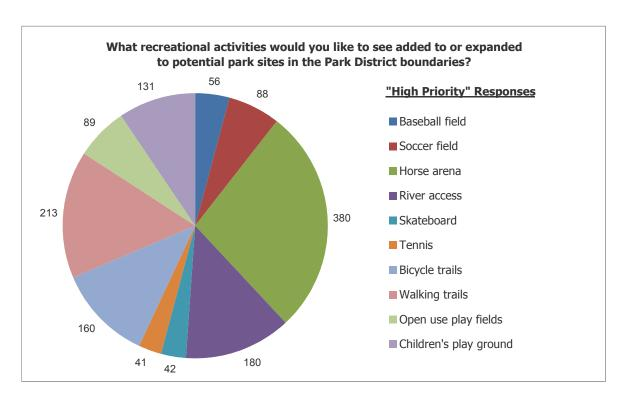
Question 4Fall City Park District - Recreational activities survey

What existing recreational opportu	unities would	ı you iike to	see improve	ea ana/or ex	kpanded at F	all City Park?	
Answer Options		High priority	Medium priority	Low priority	No interest	Rating Average	Response Count
Baseball field	5%	63	86	81	140	2.19	370
Soccer fields	7%	92	93	72	128	2.39	385
Horse arena	29%	388	102	36	55	3.42	581
Parking for Snoqualmie Valley Trail	26%	356	126	24	18	3.56	524
Access to the river	15%	204	150	65	30	3.18	449
Access to the hops shed	2%	24	66	131	128	1.96	349
General hiking, walking or play	17%	232	146	64	27	3.24	469
			•		answe	red question	698
					skipp	ped question	11
					-	total	709



Fall City Park District - Recreational activities survey

What recreational activities would you li to potential park sites in the Park Distric			panded				
Answer Options		High priority	Medium priority	Low priority	No interest	Rating Average	Response Count
Baseball field	4%	56	71	71	132	2.15	330
Soccer field	6%	88	77	53	123	2.38	341
Horse arena	28%	380	78	35	52	3.44	545
River access	13%	180	142	45	31	3.18	398
Skateboard	3%	42	77	81	148	2.04	348
Tennis	3%	41	77	98	128	2.09	344
Bicycle trails	12%	160	122	70	46	2.99	398
Walking trails	15%	213	153	57	24	3.24	447
Open use play fields	6%	89	106	78	60	2.67	333
Children's play ground	9%	131	105	72	72	2.78	380
					answere	ed question	680
					skippe	ed question	29
						total	709



Fall City Park District - Recreational activities survey

What recreational opportunity would you like to see established at Fall City Park or other potential location not listed in questions 4 or 5 above.

Response Count 262 447 709

Δn	swer Options
A11	swei Options
	answered question
	skipped question
	total
262	please keep the horse trails open - there are already so many limitations in our state for
	horseback riding trails!
261	More trails and trail access for equestrians
260	Horse trails to remain open
259	we need places that are safe to use for our horses
258	parking for horse trailers
257	Mountain Biking
256	mountain bike trails tokel east and west are amazing for xc bikes it would be nice to
	see these grow and maybe build some stuff for dirt jumping, pump track and some dh
	trails thanks for keeping the dream alive
255	whitewater kayak park
254	Mountain biking trail system with access points.
253	FENCED DOG PARK
252	Remove Hop Shed from Snoqualmie Tribe sacred ground and move to another site!
251	Mountain Bike Park facilities and trails
250	4bassball field soccer field
249	should be treated like the sacraed site it is and that hop shed needs to be burned
248	Expanded and restored natural habitat and Native American cultural uses.
247	Map and sign the trails in the forest land
246	Access to Mountain Biking Trails such as Tokul West
245	Wildlife viewing and salmon habitat enhancement should be a priority for this park also.
244	arcade and Mcdonalds
243	a fenced dog park
242	keep parking for horse trailers
241	Really need to figure out how to irrigate the center of the horse arena. The dust is so bad
	at thimes that it is likley hazardous to horses and riders.
240	n/a
239	Dressage Supplies
238	More horse trails
237	Uncover areas for large groups
236	Horse Trails are very important to our community!
235	none except hore related
234	Quading trails
233	Horse Riding "Trails"
232	Indoor arena
231	EQUESTRIAN TRAILS. Develope / keep access OPEN
230	Increased horse access to trails and parking - thanks
229	picnic areas water fountain

Fall City Park District - Recreational activities survey

228	continued access to trails across the street into weyehouser trails.
227	Opening of Raging River Left Bank Trail to public use and create connection from that to
	the Snoqualmie Trail access @ 39th St.
226	Save our arena - it's a treasure that shouldn't be lost.
225	horse access to trails
224	like horse arena and parking for trails
223	Trail access
222	would like to have access to the equestrian trails on the north side of the hiway reinstated.
221	Equestrian access to the Snovalley Trail System
220	Access to horse trails - open multi use land for all - stop pushing the horses out of King
	County! We already have to drive to get there!
219	Horse trails
218	Some how get access back to the local trails for horse back riding. Remember,
	equestrians poor a lot of money into the economy year around. Obviously, when the
	weather permits we are out in force! thankyou, Sara Jane Johnson
217	Re-gain access for horse back riding on the Snoqualmie Valley Trail!
216	Expand horseback riding on trails, reopening of access points.
215	MAINTAINANCE AND EXPANTION OF HORSE TRAILS!
214	NONE! Give back wasted tax dollars!
213	To be able to re-access the horse and bike trails again.
212	Not an answer to this question, but I wasn't aware of equine facilities there, hence my
	answer about not visiting the park. I certainly will now that I know it's there. I have two
	horses, ride regularly and am always looking for safe riding areas.
211	love to have an indoor riding arena
210	Just interested in keeping access for horseback riding
209	swimming pool
208	Need access to Fall City trails for all users, horse, bike, walkers, etc.
207	more trail access for equestrians
206	Covered equestrian arena; would be happy to pay a reasonable use fee.
205	basketball courts (with adult and children's height baskets)
204	Off leash dog area
203	dog park
202	Maintain horse and bicycle routes to Weyerhauser trails.
201	Can't think of anything else. I do love what you offer now.
200	Have access to the Snoqualmie Valley Trail again for riding
199	maintain & expand equine facilities
198	maybe a shelter for rainy days
197	Just interested in public use arena and trail access for horses Did not know this facility
	available so hadn't used it
196	Indoor Horse Show arena
195	educational signs about environment; plants, river ecology
194	Don't know
205 204 203 202 201 200 199 198 197 196 195	basketball courts (with adult and children's height baskets) Off leash dog area dog park Maintain horse and bicycle routes to Weyerhauser trails. Can't think of anything else. I do love what you offer now. Have access to the Snoqualmie Valley Trail again for riding maintain & expand equine facilities maybe a shelter for rainy days Just interested in public use arena and trail access for horses available so hadn't used it Indoor Horse Show arena educational signs about environment; plants, river ecology

Fall City Park District - Recreational activities survey

193	We need a covered arena!
192	Covered horse arena that is usable all year round not flooded out
191	It is very important to me to have access to the Snoq. Valley Trail via horseback.
190	Access to horse trails
189	Don't know
188	Keep the Horse Riding Arena, I go there about 4 times a month. Build a warm up round
	pen.
187	For me mainly access to the rails to trails from the fall city horse grounds for hiking and
	horseback riding.
186	equestrian trails/access
185	Horse access to the Snoqualmie Valley Trail
184	access to riding trails on Wyerhauser tree farm property
183	Access to horse riding trails
182	More parking for horse trailers to access ridint trails across the highway on King County's
	Snoqualmie Valley Trail
181	PLEASE KEEP the 39th St. Trailhead OPEN!!
180	restrooms -
179	Equestrian trails
178	re-open access to Sno Trail across the road from arena parking. Understand currently
	closed as well as Don Bosco w/no change in sight.
177	More riding trails
176	It's very important to me to be able to ride my horse on the trails.
175	better concession stand that is available for all to use at a reasonable cost.
174	keep horse trails open
173	Please help return access to the Snovalley trail!
172	I'd like to see a use calendar for the horse arena. That is an awesome arena and the
	only public horser arena besides Bridle Trails.
171	the past few summers have really been a pain dealing with people who come to use the
	riverparkinggarbagethere are ways for Fall City to benefit from our summer
	visitorsactually to benefit each other
170	As an equestrian, I appreciate Fall City's dedication to the horse arena. An expansion for
	horse activities and support to the local clubs would be much appreciated.
169	horse trail access
168	Horse trail access
167	better parking and access to horse trails
166	Please get the Trail Access open to SNOQ Trail!
165	keep the horse arena up
164	Farmer's Market/ Covered Pavilion for Public Use
163	Very important to re-establish the connection to the Snoqualmie Valley trail at Fall City
	Park Now that my kids are older, I'm less interested in the soccer and baseball fields, but
	certainly understand the need for them
162	A barn for on-site year round equine activities at the arena.
161	nothing that I can think of
	certainly understand the need for them A barn for on-site year round equine activities at the arena.

Fall City Park District - Recreational activities survey

160	connectivity between the horse arena/parking and trail systems and river
159	70' longeing circle with vaulting safe footing. Covered spectator seating.
158	If equestrian access across 39thPL to the RR trail is not open, I would like to see a parking
	lot that can accomodate all users: hiking, bicycle and equestrian
157	More horse shows and possibly mounted shooting
156	Leave room for Historical additions; Medium=balance large sport fields; Use "people"
	resistant building styles and materials
155	EQUESTRIAN ACTIVITIES OF ALL KINDS
154	covered 70' round pen
153	there should be a park for small children at other location other than where the arena and
	ball fields are
152	equestrian trails
151	I would like to see the horse arena maintained better and graded often. Water available in
	the summer to keep down the dust.
150	Better/Safer access to the Snoqualmie Valley Trail system for equestrians
149	Access to the Snoq. Valley Trail without having to cross highway on horseback.
148	Wider trail access to river. Leave some areas natural. How about a few picnic tables? Do
	not turn this into a city park with overuse of lights and stripes! The elementary school
	already has kids playground, basketball, etcNo use in duplicating one block away.
	alleady has kids playground, basketball, etcNo use in duplicating one block away.
147	dog park
146	equestrian / multi use trails
145	running track
144	pool!
143	Just need access to current trails that have been blocked off.
142	Sensory play grounds, horse trails
141	off leash dog park
140	Camping
139	none
138	Horse Trails
137	Covered riding arena
136	More horse trails
135	Stop blocking access to the Sno-valley trail system from the parking area!
134	Guaranteed access to the Sno. Valley trail from the Fall City Park
133	maintain access to trails for equestirians
132	
	Children's play ground
131	Horse trails!
130	Horse trails! #1 priority for me is access to the Snoqualmie Valley Trail!
130 129	Horse trails! #1 priority for me is access to the Snoqualmie Valley Trail! Horse trails
130 129 128	Horse trails! #1 priority for me is access to the Snoqualmie Valley Trail! Horse trails parking and access to equestrian trail system
130 129 128 127	Horse trails! #1 priority for me is access to the Snoqualmie Valley Trail! Horse trails parking and access to equestrian trail system Protected equestrian trails, beyond the Snoqualmie River Trail
130 129 128	Horse trails! #1 priority for me is access to the Snoqualmie Valley Trail! Horse trails parking and access to equestrian trail system

Fall City Park District - Recreational activities survey

124	More horse trailhead access and parkin
123	round pen and equestrian trails
122	Not much perhaps lacross
121	Lacrosse, Softball, Restroom?
120	Very well covered in the above survey.
119	Covered picnic areas with BBQ's
118	parking
117	camping, garden, swimming, basketball
116	Outdoor stage for plays and shows
115	Can't think of any.
114	nature trail
113	a place with trees, walking trails, maybe a pond and picnic tableswould LOVE a
	playground for the kids.
112	dog park
111	cleanliness
110	Public swimming pool
109	Community Center
108	Off leash Dog area
107	farmers market
106	Lacrosse Fields/League
105	covered picnic area, picnic tables
104	Youth Center and/or Community Center
103	farmers market, community events/art fair
102	I would like to receive updates on local recreation issues - ie the access trail, Don Bosco
101	good selection given
100	Please retain our access to the Snoq Valley Trail
99	Baseball
98	playground for kids
97	Indoor rec space for youth (other than the bus shelter, their current only hangout in Fall
	City).
96	Suspension bridge accross river
95	Firing range
94	the 39th street access road opened officially to allow trail users access to the Snoqualmie
	Valley Trail!!
93	Trail on the west side of the Snoqualmie River; colaboration with SNo Valley Rifle Club;
	Antique Logging Display - most old timers had connections with the mill or logging, lets
	not wait until they all die of old age before we try to preserve their history.
92	designated bike lanes (pref. off street) for major roads (202, 203, Preston-FC)
91	access to SV Trail
90	Basketball court
89	Softball fields: indoor activities

Fall City Park District - Recreational activities survey

the Fall City Parks transferred out of King Co. Parks to the Fall City Parks have maintaned and clean Dive Quigly with a bridge enches, a gazebo for special occaisons. Something like the new trail at the nald Park specifically dog friendly feed more people ning direct access to the Snoqualmie Valley Trail atture Trails e shoes, swimming range - see City of Portland parks nt for the public to walk the length of the Raging River dike, both sides. accilities C Airplane area for the area strian trail network of Preston Park would be great! A park that had opportunities for soccer,
Dlive Quigly with a bridge enches, a gazebo for special occaisons. Something like the new trail at the nald Park specifically dog friendly feed more people ning direct access to the Snoqualmie Valley Trail sture Trails e shoes, swimming range - see City of Portland parks at for the public to walk the length of the Raging River dike, both sides. acilities C Airplane area for the area estrian trail network of Preston Park would be great! A park that had opportunities for soccer,
Dlive Quigly with a bridge enches, a gazebo for special occaisons. Something like the new trail at the nald Park specifically dog friendly feed more people ning direct access to the Snoqualmie Valley Trail sture Trails e shoes, swimming range - see City of Portland parks at for the public to walk the length of the Raging River dike, both sides. acilities C Airplane area for the area estrian trail network of Preston Park would be great! A park that had opportunities for soccer,
enches, a gazebo for special occaisons. Something like the new trail at the nald Park specifically dog friendly feed more people ning direct access to the Snoqualmie Valley Trail ature Trails e shoes, swimming range - see City of Portland parks nt for the public to walk the length of the Raging River dike, both sides. accilities C Airplane area for the area estrian trail network of Preston Park would be great! A park that had opportunities for soccer,
nald Park specifically dog friendly feed more people ning direct access to the Snoqualmie Valley Trail sture Trails e shoes, swimming range - see City of Portland parks nt for the public to walk the length of the Raging River dike, both sides. acilities CC Airplane area for the area estrian trail network of Preston Park would be great! A park that had opportunities for soccer,
specifically dog friendly feed more people ning direct access to the Snoqualmie Valley Trail sture Trails e shoes, swimming range - see City of Portland parks nt for the public to walk the length of the Raging River dike, both sides. accilities C Airplane area for the area estrian trail network of Preston Park would be great! A park that had opportunities for soccer,
feed more people ning direct access to the Snoqualmie Valley Trail ature Trails e shoes, swimming range - see City of Portland parks nt for the public to walk the length of the Raging River dike, both sides. acilities C Airplane area for the area estrian trail network of Preston Park would be great! A park that had opportunities for soccer,
ning direct access to the Snoqualmie Valley Trail ature Trails e shoes, swimming range - see City of Portland parks nt for the public to walk the length of the Raging River dike, both sides. accilities C Airplane area for the area estrian trail network of Preston Park would be great! A park that had opportunities for soccer,
e shoes, swimming range - see City of Portland parks Int for the public to walk the length of the Raging River dike, both sides. Interest acceptable of the Raging River dike, both sides. In acceptable of the Raging River dike,
e shoes, swimming range - see City of Portland parks nt for the public to walk the length of the Raging River dike, both sides. acilities C Airplane area for the area strian trail network of Preston Park would be great! A park that had opportunities for soccer,
range - see City of Portland parks Int for the public to walk the length of the Raging River dike, both sides. In accliticies In accordance of the Area In accordance of the A
nt for the public to walk the length of the Raging River dike, both sides. acilities C Airplane area for the area strian trail network of Preston Park would be great! A park that had opportunities for soccer,
acilities C Airplane area for the area strian trail network of Preston Park would be great! A park that had opportunities for soccer,
SC Airplane area for the area strian trail network of Preston Park would be great! A park that had opportunities for soccer,
strian trail network of Preston Park would be great! A park that had opportunities for soccer,
of Preston Park would be great! A park that had opportunities for soccer,
of Preston Park would be great! A park that had opportunities for soccer,
distance of the community of the contract of t
strians, play structure equipment, tennis courts, and skateboarders, would
s the former Wells Nursery site available?
camping, gardening, farming, area for performance
d better trail acess
nessed up, I would like to pick more than 3 items.
ld only identify one use in each priority, there are more. For me publice
lking trails, bicycle and river access are high. I think the equestrian facilities
tant.
the horse arena must be maintained better.
soccer, bike and walking as high priority
• 1
ride
ride rk, Children's playground
rk, Children's playground
rk, Children's playground
rk, Children's playground sports field to generate revenue stream
ck, Children's playground sports field to generate revenue stream Valley Trail via road off Rutherford Slough. Purchase land or easement euser for permanent access. ke and walking trails, access to trail.
ck, Children's playground sports field to generate revenue stream Valley Trail via road off Rutherford Slough. Purchase land or easement euser for permanent access.
ck, Children's playground sports field to generate revenue stream Valley Trail via road off Rutherford Slough. Purchase land or easement euser for permanent access. ke and walking trails, access to trail.
ck, Children's playground sports field to generate revenue stream Valley Trail via road off Rutherford Slough. Purchase land or easement euser for permanent access. ke and walking trails, access to trail. tables.
Valley Trail via road off Rutherford Slough. Purchase land or easement euser for permanent access. ke and walking trails, access to trail. tables. #5 is formatted, we should be able to check more than one item in each
ck, Children's playground sports field to generate revenue stream Valley Trail via road off Rutherford Slough. Purchase land or easement euser for permanent access. ke and walking trails, access to trail. tables. #5 is formatted, we should be able to check more than one item in each
ck, Children's playground sports field to generate revenue stream Valley Trail via road off Rutherford Slough. Purchase land or easement euser for permanent access. ke and walking trails, access to trail. tables. #5 is formatted, we should be able to check more than one item in each
Id only identify one use in each priority, there are more. For me publice lking trails, bicycle and river access are high. I think the equestrian facilitie tant. the horse arena must be maintained better. soccer, bike and walking as high priority

Fall City Park District - Recreational activities survey

55	This park is a very important asset to horseback riders in King county. Please preserve
	truck & trailer access and parking. An improved gravel trail beside 203 from the parking
	lot to the cross walk to get to the Snoqualmie Valley Trail would be appreciated. Riding
	between the field and the road is difficult.
54	covered picnic area
53	creation (by volunteers) of native plant areas and elimination of invasive species
52	horse jumping course
51	Covered picnic areas
50	Overnight stalls for horsemen coming from a distance.
49	Better access between parking and trail access.
48	trail maintanence for bicylists, equestrians and walkers, and riding arena
47	this survey form does not work only allows 1 selection per column
46	swimming pool
45	I would mark several of the above listed activities as a high priority but the survey won't
	let me. A covered horse arena, tennis courts, play ground and walking trails to name a
	couple! Thank you!
44	More horse trails and larger parking spaces for trailers.
43	expanded horse activities
42	Partner with park district to offer local history
41	Picnic tables near river
40	Bicycle trails, open use play fields, walking trails, bike trails, skateboard,
39	let's connect Olive Quigly with a bridge
38	community swimming pool
37	A community center.
36	pool/water park
35	went I clicked on above items, if I had more than one in a priority area, the othe check
	mark disapered. Can you fix? Thanks for doing this, Sue Terbrueggen
34	unleased dog park
33	Equestrian trails
32	Basketball Court
31	Open campsites
30	community center
29	Off leash Dog area
28	I would love to see all of the above, but the survey won't let me!
27	Are you aware this form doesn't work? It won't allow choosing 2 or more buttons in the
	same column. Firefox on Mac OS 10.4 All I would visit is the horse, trail and river-related
	aspects of the park.
26	Baseball/Softball Multi-field complex with concessions and bathroom built in a way the
	soccer/football fields could also be established.
25	High priority for tennis, children's playground, walking trails.
24	Additional parking, and covered roundpen
23	I did not like this questionaire as I could only check one thing under each priority!!!
22	signal light crosssing for horses to trailhead

Fall City Park District - Recreational activities survey

21	can we push King County to get SVT access 'officially' reopened? Great job, you guys!!
20	outdoor theater structure
19	Soccer, year round field, pro-turf
18	Cover over the arena, lighting
17	There is a frisbee golf course by Northgate. That's a lot of fun!
16	outdoor squash courts, more walking trails, bike trails
15	Repairing the horse arena fencing and footing.
14	Childs play gound
13	A foot bridge over the river
12	Community concert venue
11	Picnic areas
10	Round pen. I don't think your survey was operating correctly. I wanted to say that I use
	the arena often but it would not let me select that>? Check how it is working, I could not
	say I had no interest in soccer fields since I had already said I had no interest in baseball
	fields>??
9	Fall City should work strongly to keep its open rural qualities.
8	You pretty much have it listed above, but you didn't allow me to choose more than one
	area of high priority for improvement or expansion. I get that you're trying to prioritize
	what to work on first, but it might have been better to have me list the items in order of
	priority so that you could have comprehensively grouped all of our responses together. I
	think you're missing the opportunity to order the priorities. For example, for question 5 I
	would put adding tennis courts as a priority #1, playground #2, river access #3, bicycle
	trails #4, skateboard #5, horse arena #6, soccer fields #7, baseball field #8, walking trails
	#9, open use play fields #10. Just my thought.
7	Fix questions/survey did not allow answers to all!!!
6	I can't take this survey because it will not let me make choices with in the multiple
	scenarios.
5	Would like to see the Horse Arena footing improved.
4	Cover all or part of the horse arena
3	Soccer
2	In question #3 above it only allows you to choose one option for High Priority, and i use
	the horse arena often and also use the trail access for biking and running just as often. I
	would like to see the field in front of the park purchased for additional play area and
	parking, maybe something with a visual impact that is a nice entry to our town, like the
	Totem garden is.
1	reinforce trail linkage to Snoqualmie Valley Trail

THIS PAGE LEFT INTENTIONALLY BLANK